

All correspondence to be addressed to the Chief Executive Officer PO Box 191 BARCALDINE QLD 4725

<u>council@barc.qld.gov.au</u> www.barcaldinerc.qld.gov.au

ABN: 36 154 302 599

#### **DECISION NOTICE**

(Section 334 of the Sustainable Planning Act 2009)

Council File Reference:

DA 10/1617

Council Contact:

Geoff Rintoul

Council Contact Phone:

(07) 4652 9999

**Development Application** 

Development Permit – Material Change of Use for "Park" and "Tourist Facility" – Muttaburrasaurus Interpretation Centre

Lot 1 on RP603773 and Lot 2 on RP603773

9 - 11 Bruford Street, Muttaburra

#### Pursuant to section 335 of the Sustainable Planning Act 2009 (SPA):

#### (1) <u>DATE OF DECISION</u>

On 21 December 2016 Barcaldine Regional Council decided the development application seeking:

Development Permit – Material Change of Use for "Park" and "Tourist Facility" – Muttaburrasaurus Interpretation Centre

(2)

**APPLICANT DETAILS** 

Name:

Barcaldine Regional Council

Postal Address:

c/- Campbell Higginson Town Planning

PO Box 692

**ASHGROVE QLD 4060** 

Attention: Rachel Campbell

Phone No.:

(07) 3366 1700

Email:

chp@bigpond.com

Phone: 07 4651 5600 Fax: 07 4651 1778

#### (3) SUBJECT SITE – PROPERTY DESCRIPTION

RPD and Lot 1 on RP603773 and Lot 2 RP603773 Street Address: 9 and 11 Bruford Street, Muttaburra

#### (4) <u>REFERRAL AGENCIES</u>

Pursuant to sections 250(a) and 251(a) of the Sustainable Planning Act 2009 (SPA) and Schedule 7 Referral Agencies and their Jurisdictions of the Sustainable Planning Regulation 2009 (SP Reg), the following referral agency was prescribed for the development application.

Referral Agency Name and Type	Referral Agency Address		
Department of Infrastructure, Local Government and Planning— as	<u>Via Post:</u> State Assessment and Referral Agency		
concurrence agency	Mackay Isaac Whitsunday Regional Office		
<ul> <li>Department of Transport and Main Roads (DTMR) with Jurisdiction</li> </ul>	Level 4, 44 Nelson Street PO Box 257 MACKAY QLD 4740		
	Via Email: MIWSARA@dilgp.qld.gov.au		
	Via MyDAS: www.dilgp.qld.gov.au		

Refer to Attachment B for Department of Infrastructure, Local Government and Planning, Amended Concurrence Agency Response (dated 15 December 2016).

#### (5) <u>DECISION</u>

The development application has been assessed and is:

	Approved in Full
	Approved in Part
☑	Approved in Full, with Conditions
	Approved in Part, with Conditions
	Refused

#### (6) APPROVAL UNDER SECTION 331

Pursuant to section 331 of SPA, the development application <u>has not</u> been deemed to be approved.

#### (7) <u>DETAILS OF APPROVAL</u>

Aspect of Development	Development Permit	Preliminary Approval
Carrying out Building Work		
Carry out Operational Work		
Making a Material Change of Use for "Park" and "Tourist Facility" – Muttaburrasaurus Interpretation Centre	Ø	
Reconfiguring a Lot		

# (8) <u>CONFLICT WITH A RELEVANT INSTRUMENT AND REASONS FOR THE DECISION DESPITE THE CONFLICT</u>

The assessment manager <u>does not</u> consider that the assessment manager's decision conflicts with a relevant instrument.

#### (9) <u>SUBMISSIONS</u>

Not applicable.

#### (10) APPROVED PLANS

The approved plans for this Development Permit for Material Change of Use for "Park" and "Tourist Facility" – Muttaburrasaurus Interpretation Centre are listed in the table below. Refer to Attachment A for a copy of the approved plans.

Reference	13013 EX-100 ISSUE A
Description:	"EXISTING SITE PLAN", Brian Hooper Architect, dated AUG'16
Amendments:	Nil
Reference	13013 WD-100 ISSUE B
Description:	"PROPOSED SITE PLAN", Brian Hooper Architect, dated AUG'16
Amendments:	Nil
Reference:	13013 WD-101 ISSUE B
Description:	"PROPOSED PLAN", Brian Hooper Architect, dated AUG'16
Amendments:	Nil
Reference:	13013 WD-200 ISSUE A
Description:	"NORTH & SOUTH ELEVATIONS", Brian Hooper Architect, dated AUG'16
Amendments:	Nil
Reference:	13013 WD-201 ISSUE A
Description:	"EAST AND WEST ELEVATIONS", Brian Hooper Architect, dated AUG'16
Amendments:	Nil

Development Approval – Development Permit for Material Change of Use for: "Park" and "Tourist Facility" – Muttaburrasaurus Interpretation Centre

17(0),	CONTINUITOR
4 % (S.	Approved Use
1.	Approval is granted for the purpose of Material Change of Use for "Park" and "Tourist Facility" – Muttaburrasaurus Interpretation Centre
/# \$ 1 / \$ / \$ / \$ / \$ / \$ / \$ / \$ / \$ / \$	Approved Plans
2.	The development shall be undertaken generally in accordance with supporting information supplied by the applicant with the development application and the approved plans listed in Item 10 (above) of this Decision Notice.
	Operating Hours
3.	Operation of the use shall occur generally between the hours of 8:00 am and 6:00 pm.
	Refuse
4.	Provision shall be made for the on-site collection of general refuse in covered waste containers with a capacity sufficient for the use. At all times while the use continues, waste containers shall be maintained in a clean and tidy state and shall be emptied and the waste removed from the site on a regular basis.
12 Abril 14 Abril	Lighting
5.	Lighting of the site, including any security lighting, shall be such that the lighting intensity does not exceed 8.0 lux at a distance of 1.5 metres from the site at any property boundary. All lighting shall be directed or shielded so as to ensure that no glare directly affects nearby properties or the operational safety of the State-controlled road (Cramsie Muttaburra Road).
Section 1	Noise
6.	All external plant and equipment, including air-conditioning units, shall be acoustically screened and treated to ensure compliance with <i>Environmental Protection (Noise) Policy 2008.</i>
	Vehicle Access
7.	The existing vehicle crossover to Lot 1 on RP603773 shall be retained, as shown on approved plan 13013 WD-100 Issue B "Proposed Site Plan", Brian Hooper Architect, dated AUG'16 ".
8.	The existing vehicle crossover to Lot 2 on RP603773, as shown on approved plan 13013 WD-100 Issue B "Proposed Site Plan", Brian Hooper Architect, dated AUG'16 ", shall be closed and the kerb and channel reinstated.
	Water Supply
9.	The existing connection from Lot 2 on RP603773 to the reticulated water supply system shall be retained and upgraded if necessary, in accordance with Schedule 1,

MO.	CXCINIDIDATION
· · · · · · · · · · · · · · · · · · ·	Division 3: Standards for Water Supply of the Aramac Shire Planning Scheme or to other accepted and Council endorsed engineering standards.
10.	Electricity  Lot 2 on RP603773 shall be connected to the reticulated electricity supply in accordance with relevant standards required by the service provider.
TANK TE	Stormwater
11.	The site shall be adequately drained and all stormwater shall be disposed of in accordance with Schedule 1, Division 5: Standards for Stormwater Drainage, Section 5.1 of the Aramac Shire Planning Scheme or to other accepted and Council endorsed engineering standards.
18471 (127)	Érosion Control
12.	Best practice soil erosion control techniques shall be used at the location of all works to be completed on the site in accordance with Schedule 1, Division 1: Standards for Construction Activities, Section 1.1 of the Aramac Shire Planning Scheme or to other accepted and Council endorsed engineering standards, and <i>State Planning Policy</i> , April 2016, Part H, Appendix 3 – <i>SPP Code: Water Quality</i> , Table A: <i>Construction phase – stormwater management design objectives</i> . Soil erosion controls shall remain in place for the duration of construction.
13.	No construction shall take place until the appropriate erosion control and silt collection measures are in place as required by Condition 34 (above). Such erosion control and silt collection measures shall remain on-site throughout the construction period.
43.544 10.544	Amalgamation of Lots
14.	Lots 1 and 2 on RP603773 shall be amalgamated.
15.	A Plan of Survey of the amalgamation of Lots 1 and 2 on RP603773, prepared by a licensed surveyor, shall be lodged with the Registrar of Titles for registration and issuing of Title in respect of the amalgamated Lot.
- W. V. V. - W. V. V. V.	Timing of Works
16.	All works required by the conditions of approval for closure of crossover, water supply connection, electricity supply connection and stormwater drainage shall be completed prior to the commencement of the use.
	Cost of Works and Services
17.	The cost of carrying out works and providing services to the premises, as required by the conditions of approval, shall be at the expense of the applicant.
	Payment of Rates and Charges
18.	All outstanding rates and charges shall be paid to Council prior to the commencement of the use.
	Compliance with Conditions
19.	All conditions of this Approval shall be complied with prior to commencement of the use

# (12) <u>CONCURRENCE AGENCY CONDITIONS</u> (Department of Infrastructure, Local Government and Planning)

Pursuant to section 335(1)(e)(ii) of SPA, the following condition is a Concurrence Agency condition imposed by the Department of Infrastructure, Local Government and Planning (as Concurrence Agency) which must form part of this Development Approval – Decision Notice.

NO.	CONDITION	TIMING
1.	The development must be carried out generally in accordance	Prior to the
	with the following plans:	commencement of
		use and to be
	12 October 2016, reference WD-100 and revision B.	maintained at all
		times.

Refer to Attachment B for a copy of the Department of Infrastructure, Local Government and Planning's Concurrence Agency Response (dated 15 December 2016).

#### (13) CODES FOR SELF-ASSESSABLE DEVELOPMENT

Not applicable.

# (14) OTHER DEVELOPMENT PERMITS OR COMPLIANCE PERMITS REQUIRED

Listed below are other development permits and/or compliance permits that are necessary to allow the development to be carried out

M	Carrying out Building Work
	Carry out Operational Work
	Making a Material Change of Use of premises
	Reconfiguring a Lot

#### (15) RIGHTS OF APPEAL FOR APPLICANT

Refer to Attachment C for a copy of the relevant extracts of SPA which detail your appeal rights regarding this decision.

#### (16) NOTES

#### The Relevant Period

Pursuant to section 341 of the *Sustainable Planning Act 2009*, this approval shall lapse if the use under this Approval has not commenced within four (4) years from the day the approval takes effect.

#### **Aboriginal Cultural Heritage**

This approval in no way removes the duty of care responsibility of the applicant under the *Aboriginal Cultural Heritage Act 2003*. Pursuant to Section 23(1) of the *Aboriginal Cultural Heritage Act 2003*, a person who carries out an activity must take all reasonable and practicable measures to ensure the activity does not harm Aboriginal cultural heritage (the "cultural heritage duty of care").

#### (17) **ASSESSMENT MANAGER**

Name: Barcaldine Regional Council

Signature Misueard Date:

Attachment A – Approved Plans

Attachment B - Referral Agency Response

Attachment C - SPA Extracts relating to Appeal Rights

### **Attachment A**

### **Approved Plans**

### Development Permit for Material Change of Use for "Park" and "Tourist Facility" — Muttaburrasaurus Interpretation Centre

Reference	13013 EX-100 ISSUE A
Description:	"EXISTING SITE PLAN", Brian Hooper Architect, dated AUG'16
Amendments:	Nil
Reference	13013 WD-100 ISSUE B
Description:	"PROPOSED SITE PLAN", Brian Hooper Architect, dated AUG'16
Amendments:	Nil
Reference:	13013 WD-101 ISSUE B
Description:	"PROPOSED PLAN", Brian Hooper Architect, dated AUG'16
Amendments:	Nil
Reference:	13013 WD-200 ISSUE A
Description:	"NORTH & SOUTH ELEVATIONS", Brian Hooper Architect, dated AUG'16
Amendments:	Nil
Reference:	13013 WD-201 ISSUE A
Description:	"EAST AND WEST ELEVATIONS", Brian Hooper Architect, dated AUG'16
Amendments:	Nil

#### development data site address 9 bruford street, muttaburra registered plan lots 1 & 2 RP603773 site area lot 1 767m2, lot 2 3280m2 combined area 4047m<sup>2</sup> local authority barcaldine regional council legend sewer line (from records) (to be determined on site) N.S 12.69 (N1) D 2.01 I.L 10.71 O.L 10.68 Dinosaur Length: 8.6m - Body Width 1.5 @ widest point & head turn width 0.5 Orientation: 131.5 Degrees RL Tail: 214.2 Gnd 212.83 - RL Back: 216.3 RL Head: 216.8 Gnd 212.8 LOT 3 RP604629 N.S 12.23 D 0.98 I.L O.L 11.25 212.500 100.584m LOT 1 RP603773 SITE ACCESS 2.5m WIDE 100.584m ETb 77 SITE ACCESS 2.5m WIDE d (3) (04) LOT 2 RP603773 3280m² SHELTER 0 EXISTING SEWER LINE (FROM RECORDS) LOT 1 RP619365 N.S 11.25 (N1) D 1.46 IL 09.82 O.L 09.79 **BARCALDINE REGIONAL** COUNCIL **APPROVED PLAN** referred to in and subject to the conditions in Council's Decision Notice Approval Date: 21 December 2016 Application Number: 101617 existing site plan SCALE 1:500 @ A3 Model, 7/10/2016 11:36:08 AM

#### **NOTES**

All works to be in accordance with all relevant government legislation, codes and acts as noted herein but not limited to the following; Local Authority by-laws, Building Code of Australia 2005 (Volume Two), Australian Standards, Qld Building Act 1996, Workplace Health & Safety Act.

Ensure structural integrity of building during construction, use props, stays and bracing as required.

Demolition work & breaking out shall be done in a careful manner in accordance with best trade practice. Contractor to confirm all materials to be retained by proprietor prior to commencement. Make good to existing structure to receive new works.

These dwgs to be read in conjunction with structural, electrical & mechanical engineers documentation.

#### **DEMOLITION SCHEDULE**

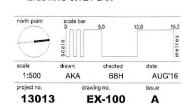
- (1) Locate and disconnect electricity supply, strip out all redundant electrical equipment and services and dispose off site. Make safe underground supply and consult electrical engineer as to whether the supply can be re-used. Refer electrical consultants details.
- (2) Carefully remove existing fence panels and hand over to council clerk of works. Break out existing concrete footings and steel fence posts and dispose off site.
- (03) Carefully remove existing steel shade structure columns and hand over to council clerk of works. Break out existing concrete footings and dispose off site.
- (4) Remove existing tree / vegetation including root system / stump and dispose off site
- (05) Carefully remove existing Dinosaur and store for re-use.

  Contractor to agree with council clerk of works suitable storage location and method. Contractor to provide method statement for safe removal and storage of dinosaur prior to commencement of works, Break out and dispose off site existing dinosaur footing.
- (06) Break up pond and surrounding rock landscaping and dispose off site.
- (07) Locate and disconnect water supply, strip out all redundant plumbing and dispose off site.

A TENDER ISSUE

NOT FOR CONSTRUCTION

Issue rev	vision	date
	ntractor shall confirm all levels, dim noing construction. Do not scale of	
	ricing construction. Do not scale of life of Works to be read in conjuncti	
<ul> <li>Contract</li> </ul>	ctor to notify Architect of orr mission	
	hedules. sions and Plans are the copyright	L/Ddu - Unana - Ausbitant and
	reproduced in whole or in part wit	
STATE OF THE PARTY OF	A CREAT STATE OF THE STATE OF T	
briai	n hooper a	archited
	the state of the s	^
5 Norr	manby Street Ye	eppoon Q. 470
p: 07 4925 0	manby Street Ye	024757 e; bharch@blgpond.
client	to south and a south a second	Name - Was in Gertal Road
(5)(5)(5)		
BAR	CALDINE REGIO	NAL
COL	JNCIL	
000	NOIL	
project		
TLIM	TABURRASAUR	110
INTE	ERPRETATION C	ENTRE
drawing		
	STING SITE PLAN	20



#### development data site address 9 bruford street, muttaburra registered plan lots 1 & 2 RP603773 site area lot 1 767m2, lot 2 3280m2 combined area 4047m2 local authority barcaldine regional council legend sewer line (from records) storm water line (proposed) underground electricity cable --- --- -----(proposed) N.S 12.69 ON1 D 2.01 I.L 10.71 O.L 10.68 Ï LOT 3 RP604629 N.S 12.23 D 0.98 I.L O.L 11.25 100.584m LOT 1 RP603773 2.5m WIDE BUILDING AXIS 30° FROM E / W BOUNDARIES OELP SITE ACCESS 2.5m WIDE ROCK BERM-ROOFWATER TO DISCHARGE TO PERMEABLE-ROCK BERM AND DISSIPATE NATURALLY THROUGH EXISTING GROUND. INTERPRETATION CENTRES RS-1 PROFILED METAL ROOF SHEET LOT 2 RP603773 SS-1 WIRE ROPE NETTING AS SCHEDULED-3280m² SHELTER RELOCATED EXIST. REPLICA MUTTABURRASAURUS-GAB-1 LOCAL ROCK FILLED GABION WALL-INTERNAL CHANNEL DRAIN TO DISCHARGE-TO STORM WATER PIT TO L.A REQ BWM (FROM RECORDS) LOT 1 RP619365 54580 N.S 11.25 ON1 D 1.46 I.L 09.82 O.L 09.79 **BARCALDINE REGIONAL** COUNCIL **APPROVED PLAN** referred to in and subject to the conditions in Council's Decision Notice Approval Date: 21 December 2016 proposed site plan 101617 Application Number: SCALE 1:500 @ A3

#### NOTES

All works to be in accordance with all relevant government legislation, codes and acts as noted herein but not limited to the following; Local Authority by-laws, Building Code of Australia 2005 (Volume Two), Australian Standards, Qld Building Act 1996, Workplace Health & Safety Act.

Ensure structural integrity of building during construction, use props, stays and bracing as required.

Demolition work & breaking out shall be done in a careful manner in accordance with best trade practice. Contractor to confirm all materials to be retained by proprietor prior to commencement. Make good to existing structure to receive new works.

These dwgs to be read in conjunction with structural, electrical & mechanical engineers documentation.

NOT FOR CONSTRUCTION

B BUILDING PEPOSTIONED TO CLEAR SEWER 12/10/ A TENDER ISSUE 07/10/

- The contractor shall confirm all levels, dimensions, and setout commencing construction. Do not scale off drawings.
- Schedule of Works to be read in conjunction with these grawings.
   Contractor to notify Architect of ommissions or discrepancies in draw and Schedules.
- These designs and Plans are the copyright of Brian Hooper Architect and cannot be reproduced in whole or in part without written permission.

### brian hooper architect

5 Normanby Street Yeppoon Q. 4703 p: 07 4925 0750 f: 07 4939 3668 m: 0413 024757 e: bharch@bigpond.com

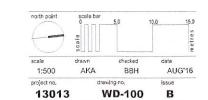
ctent

BARCALDINE REGIONAL COUNCIL

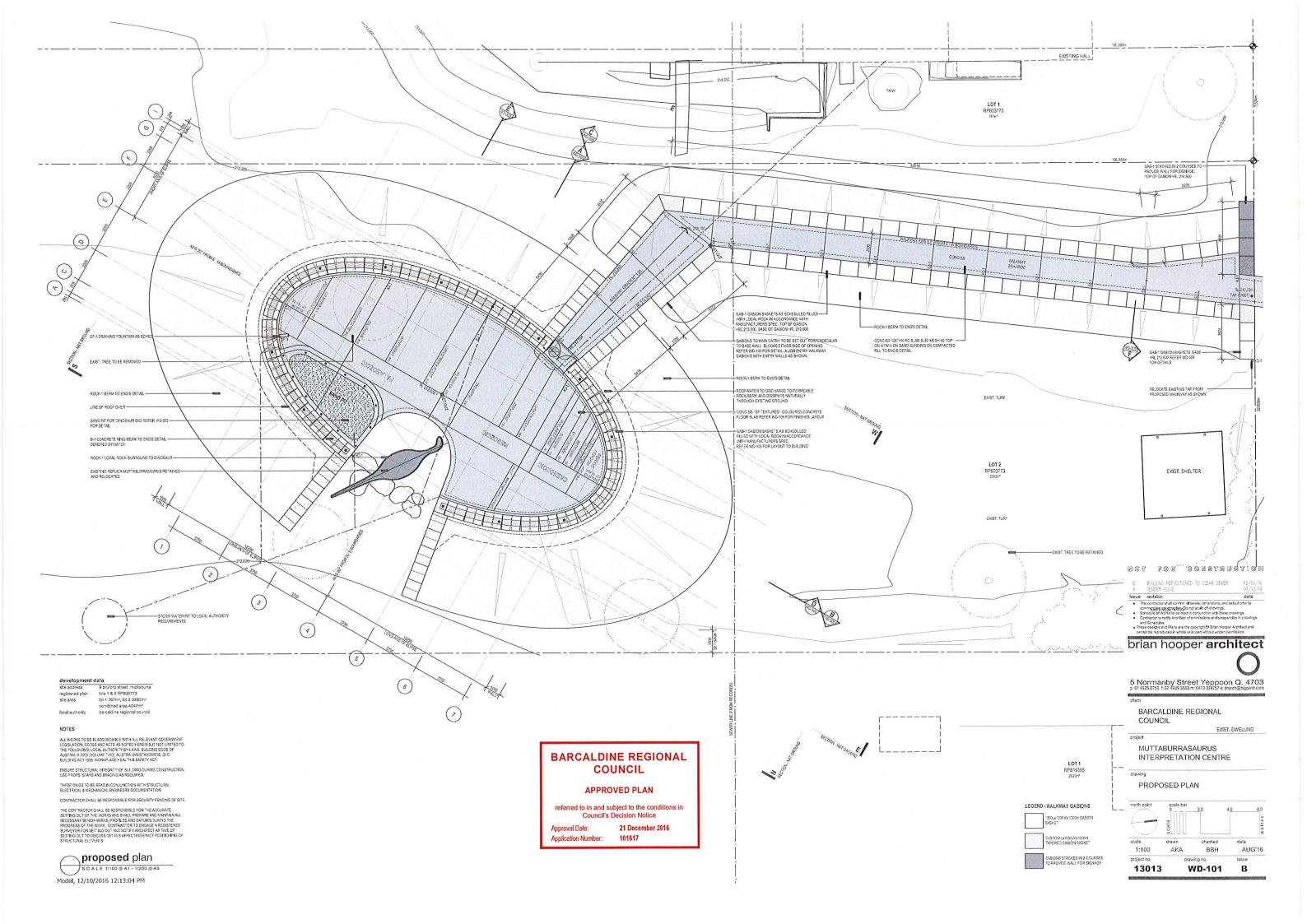
MUTTABURRASAURUS
INTERPRETATION CENTRE

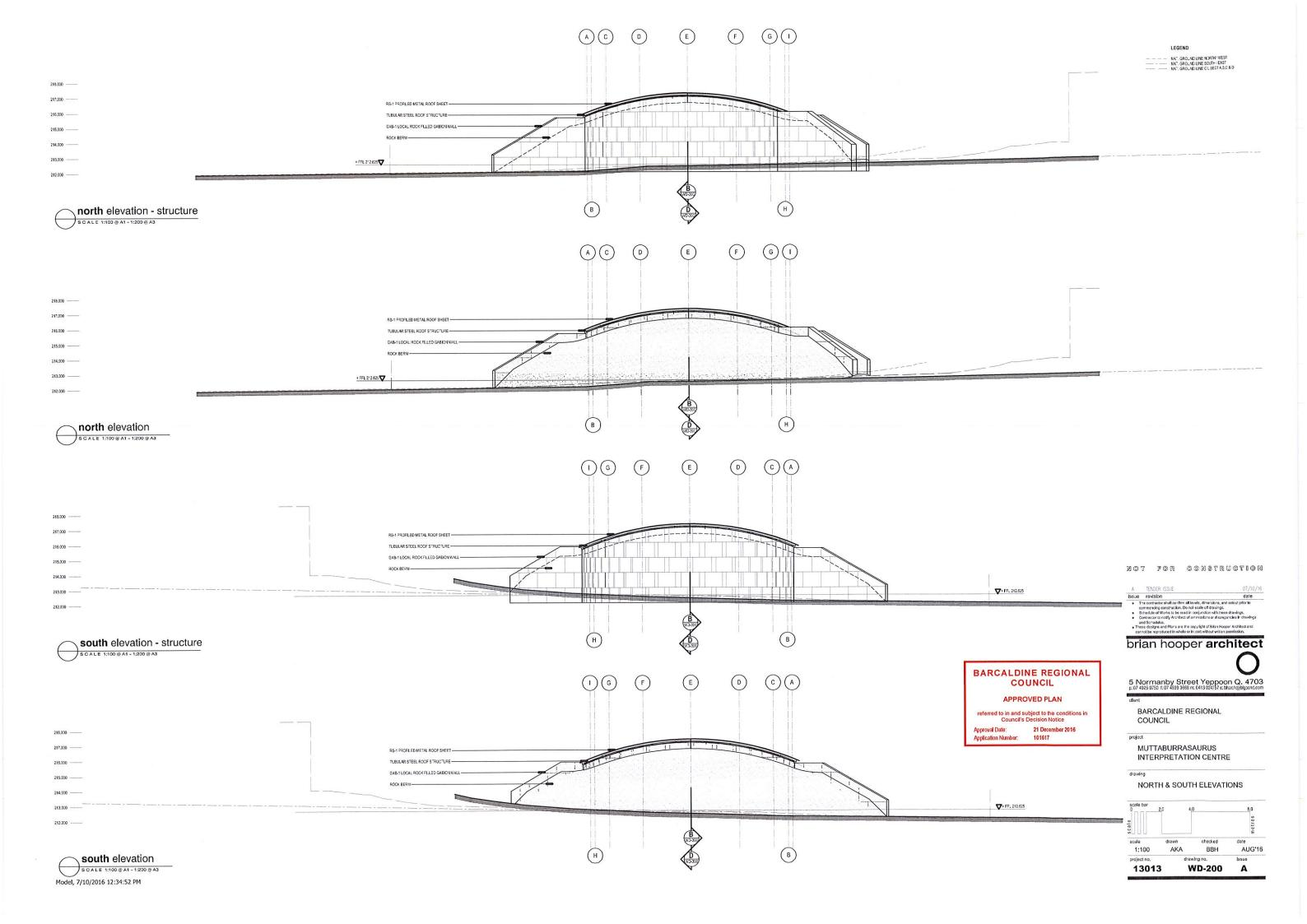
drawing

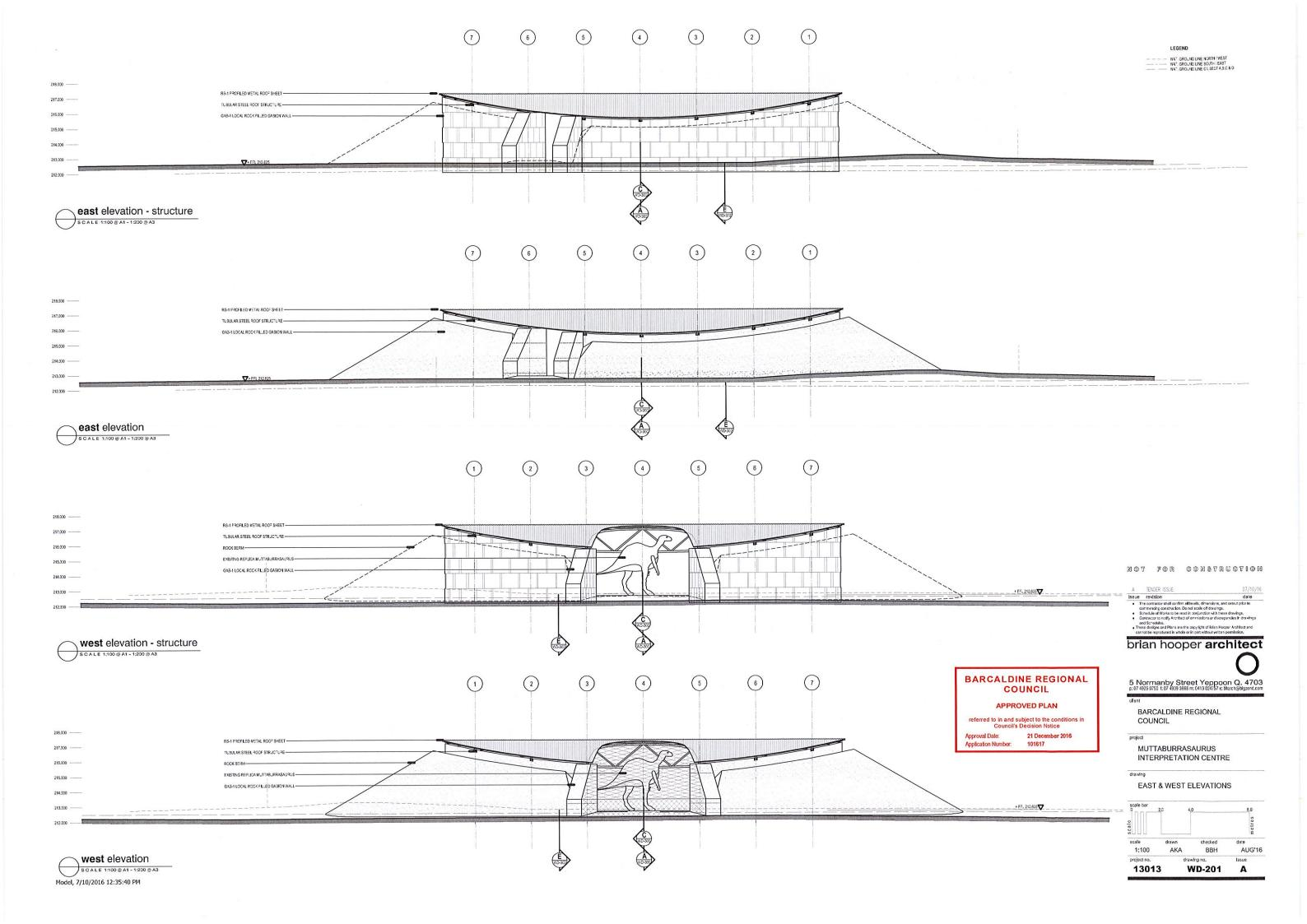
PROPOSED SITE PLAN



Model, 12/10/2016 12:09:51 PM







# **Attachment B**

# **Referral Agency Response**

Referral Agency	Date of Response	
The Department of Infrastructure, Local Government and Planning (DILGP) — as a Concurrence Agency.	15 December 2016	



Department of Infrastructure, Local Government and Planning

Our reference:

SDA-0916-033815

Your reference: 101617

15 December 2016

Chief Executive Officer Barcaldine Regional Council PO Box 191 Barcaldine QLD 4725

Attention: Brett Walsh

Dear Mr. Walsh,

Amended Concurrence agency response—given under section 290(1)b)(ii) - with conditions given under section 285 of the Sustainable Planning Act 2009 for Development Permit - Material Change of Use for "Park" and "Tourist Facility" -Muttaburrasaurus Interpretation Centre over Lot 1 and Lot 2 on RP603773 at 9 and 11 Bruford Street, Muttaburra QLD 4732

The referral agency material for the development application described below was received by the Department of Infrastructure, Local Government and Planning under section 272 of the Sustainable Planning Act 2009 on 22 September 2016.

The Department of Infrastructure, Local Government and Planning issued a concurrence agency response under section 285 of the Sustainable Planning Act 2009 on 12 October 2016.

On 12 December 2016, the department received advice that the application had been changed in response to an information request. As a result, the department provided notice that it proposed to amend its response. The department has now changed its concurrence agency response, the details of which are attached.

#### Applicant details

Applicant name:

Barcaldine Regional Council c/- Campbell Higginson Town

**Planning** 

Applicant contact details:

PO Box 692

Ashgrove Queensland 4060

chp@bigpond.com

Page 1

Mackay Isaac Whitsunday Regional Office Level 4, 44 Nelson Street PO Box 257 Mackay QLD 4740

#### Site details

Street address:

9 & 11 Bruford Street, Muttaburra QLD 4732

Lot on plan:

Lot 1 on RP603773; Lot 2 on RP603773

Local government area:

Barcaldine Regional Council

#### **Application details**

Proposed development:

Development Permit - Material Change of Use for "Park" and "Tourist Facility" - Muttaburrasaurus Interpretation

Centre

#### Referral triggers

The development application was referred to the department under the following provisions of the *Sustainable Planning Regulation 2009*:

Referral trigger

Schedule 7, Table 3, Item 1 - State Controlled Road

#### Conditions

Under section 287(1)(a) of the Sustainable Planning Act 2009, the conditions set out in Attachment 1 must be attached to any development approval.

#### Reasons for decision to impose conditions

Under section 289(1) of the *Sustainable Planning Act 2009*, the department must set out the reasons for the decision to impose conditions. These reasons are set out in Attachment 2.

#### Approved plans and specifications

The department requires that the following plans and specifications set out below and in Attachment 3 must be attached to any development approval.

Drawing/Report Title	Prepared by	Date	Reference no.	Version/Issue	
Aspect of development: Material change of use					
Proposed Site Plan	Brian Hooper Architect	12 October 2016	WD-100	Issue B	

A copy of this response has been sent to the applicant for their information.

For further information, please contact Vivian Luxton, Planning Officer, SARA Mackay Isaac Whitsunday (07) 4898 6815, or email viv.luxton@dilgp.qld.gov.au who will be pleased to assist.

Yours sincerely

Patrick Ruettjes

Patrick Zithy

Manager (Planning) - Mackay Isaac Whitsunday Regional Office

cc: Barcaldine Regional Council, chp@bigpond.com enc: Attachment 1—Conditions to be imposed

Attachment 2—Reasons for decision to impose conditions Attachment 3—Approved Plans and Specifications

Our reference: SDA-0916-033815

Your reference: 101617

#### Attachment 1—Conditions to be imposed

No.	Conditions	Condition timing		
Development Permit - Material Change of Use for "Park" and "Tourist Facility" – Muttaburrasaurus Interpretation Centre				
Schedule 7, Table 3, Items 1—Pursuant to section 255D of the <i>Sustainable Planning Act 2009</i> , the chief executive administering the <i>Sustainable Planning Act 2009</i> nominates the Director-General of the Department of Transport and Main Roads to be the assessing authority for the development to which this development approval relates for the administration and enforcement of any matter relating to the following condition:				
1.	The development must be carried out generally in accordance with the following plans:	Prior to the commencement of use and to be		
	<ul> <li>Proposed Site Plan prepared by Brian Hooper Architect dated 12 October 2016, reference WD-100 and revision B.</li> </ul>	maintained at all times.		

Our reference: SDA-0916-033815

Your reference: 101617

#### Attachment 2—Reasons for decision to impose conditions

The reasons for this decision are:

• To ensure the development is carried out generally in accordance with the plans of development submitted with the application.

#### development data

site address

9 bruford street, muttaburra

lots 1 & 2 RP603773 registered plan site area

lot 1 767m2, lot 2 3280m2

combined area 4047m<sup>2</sup>

local authority barcaldine regional council

legend

sewer line (from records) storm water line (proposed) (proposed)

N.S 12.23 D 0.98 I.L O.L 11.25

212.500 -

ROCK BERM-

BUILDING AXIS 30° FROM E / W BOUNDARIES

ROOFWATER TO DISCHARGE TO PERMEABLE-

THROUGH EXISTING GROUND

RS-1 PROFILED METAL ROOF SHEET-

SS-1 WIRE ROPE NETTING AS SCHEDULED-RELOCATED EXIST. REPLICA MUTTABURRASAURUS

GAB-1 LOCAL ROCK FILLED GABION WALL

INTERNAL CHANNEL DRAIN TO DISCHARGE-TO STORM WATER PIT TO L.A REQ

PLANS AND DOCUMENTS Referred to in the **DEVELOPMENT APPROVAL** 

Date: 15/12/2016

N.S 12.69 O N1 D 2.01 IL 10.71 O.L 10.68 "

EXISTING SEWER LINE (FROM RECORDS)

N.S 11.25 (N1) D 1.46 I.L 09.82 O.L 09.79

54580

> LOT 1 RP603773

> LOT 2 RP603773

LOT 1 RP619365 0

SHELTER

212.500

LOT 3 RP604629

100.584m

INTERPRETATION CENTRES

QUEENSLAND GOVERNMENT

SCALE 1:500 @ A3

proposed site plan

Model, 12/10/2016 12:09:51 PM

#### **NOTES**

All works to be in accordance with all relevant government legislation, codes and acts as noted herein but not limited to the following; Local Authority by-laws, Building Code of Australia 2005 (Volume Two), Australian Standards, Qld Building Act 1996, Workplace Health & Safety Act.

Ensure structural integrity of building during construction, use props, stays and bracing as required.

Demolition work & breaking out shall be done in a careful manner in accordance with best trade practice. Contractor to confirm all materials to be retained by proprietor prior to commencement. Make good to existing structure to receive

These dwgs to be read in conjunction with structural, electrical & mechanical engineers documentation.

# NOT FOR CONSTRUCTION

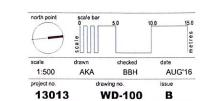
### brian hooper architect

5 Normanby Street Yeppoon Q. 4703 p: 07 4925 0750 f: 07 4939 3668 m: 0413 024757 e: bharch@bigpond.com

BARCALDINE REGIONAL COUNCIL

MUTTABURRASAURUS INTERPRETATION CENTRE

PROPOSED SITE PLAN



### **Attachment C**

# Extracts from the Sustainable Planning Act 2009 Relating to Appeal Rights

Part 1	Appeals to Court Relating to Development Applications and Approvals	Chapter 7, Part 1, Division 8 (Part of)	
Part 2	Making an Appeal to Court	Chapter 7, Part 1, Division 11 (Part of)	

# PART 1 – APPEALS TO COURT RELATING TO DEVELOPMENT APPLICATIONS AND APPROVALS

Chapter 7, Part 1, Division 8 (Part of)

#### 461 Appeals by applicants

- An applicant for a development application may appeal to the court against any of the following—
  - (a) the refusal, or the refusal in part, of the development application;
  - (b) any condition of a development approval, another matter stated in a development approval and the identification or inclusion of a code under section 242;
  - (c) the decision to give a preliminary approval when a development permit was applied for;
  - (d) the length of a period mentioned in section 341;
  - (e) a deemed refusal of the development application.
- (2) An appeal under subsection (1)(a), (b), (c) or (d) must be started within 20 business days (the applicant's appeal period) after—
  - (a) if a decision notice or negotiated decision notice is given—the day the decision notice or negotiated decision notice is given to the applicant; or
  - (b) otherwise—the day a decision notice was required to be given to the applicant.
- (3) An appeal under subsection (1)(e) may be started at any time after the last day a decision on the matter should have been made.

#### PART 2 – MAKING AN APPEAL TO COURT

Chapter 7, Part 1, Division 11 (Part of)

#### 481 How appeals to the court are started

- (1) An appeal is started by lodging written notice of appeal with the registrar of the court.
- (2) The notice of appeal must state the grounds of the appeal.
- (3) The person starting the appeal must also comply with the rules of the court applying to the appeal.
- (4) However, the court may hear and decide an appeal even if the person has not complied with subsection (3).